

Report of the Strategic Director, Regeneration to the meeting of Bradford West Area Committee to be held on 16 September 2015

G

Subject:

Annual update on Road Safety in Bradford West

Summary statement:

This report seeks to update members on current casualty levels and trends in Bradford West and on the Road Safety education, training and publicity initiatives aimed at reducing these casualties.

Mike Cowlam
Strategic Director
Regeneration and Culture

Report contact: Sue Snoddy
Casualty Reduction & Road Safety

Partnership Manager Phone: 01274 437409

E-mail: sue.snoddy@bradford.gov.uk

Portfolio:

Housing, Planning & Transport

Overview & Scrutiny Area:

Environment and Waste Management





1. SUMMARY

1.1 This report seeks to update members on current casualty levels and trends in Bradford West and on the Road Safety education, training and publicity initiatives aimed at reducing these casualties.

2. BACKGROUND

- 2.1 A report on proposals for the devolution of Road Safety funding was considered by the Bradford West Area Committee on 21 November 2012. At the meeting members resolved to support an evidence based approach to determine Road Safety priorities. It was also resolved to present an annual 'State of the Nation' style report detailing casualty numbers/trends and details of ongoing and proposed road safety education, training and publicity initiatives to the Area Committee.
- 2.2 The West Yorkshire Local Transport Plan has set a target to reduce the number of fatal and serious road casualties in West Yorkshire by 50% by 2026. This reduction target uses the 2005 2009 average figure as a baseline. For the Bradford district this equates to a reduction from 248 to 124 casualties.
- 2.3 A 'Road Casualties' report is published annually. Based on Police Road Traffic Collision records the report identifies casualty reduction priorities for the District. This report takes into account the most recent full year data available, i.e. 2014, and trends in comparison to preceding years.
- 2.4 In 2014 there was an overall increase in casualties in the Bradford District but the long term downward trend has been maintained. This mirrors the trend for West Yorkshire. Appendix 1 shows the present position for the Bradford District.
- 2.5 In Bradford West there was an overall decrease in casualties and, as with the District, the long term trend is downward. Appendix 2 shows the present position for Bradford West.
- 2.6 Public Health (PH) now provides financial support for the Road Safety Team. An Inter Departmental Agreement has been agreed linking the Road Safety Team programme with PH outcomes which include; killed and serious injuries, hospital admissions caused by unintentional injury, infant mortality and mortality rate from causes considered preventable.
- 2.7 The Road Safety Team operates on a district-wide basis. Staff and financial resources are allocated to education, training and publicity programmes based on priorities identified for greatest impact on casualty reduction. Between August 2014 and July 2015 the team delivered the programmes set out in Appendix 3. These programmes are highlighted in the Bradford Metropolitan District Road Safety Plan, which is supported by the Area Committees.





2.8 Car occupants account for the highest number of casualties and are targeted through publicity campaigns and enforcement. Education and training initiatives, delivered at local level, target the 0-19 age group through work with schools, other educational establishments, youth organisations, multi-agency partnerships and Area Coordinator teams.

3. OTHER CONSIDERATIONS

Activities in Bradford West during 2014 - 2015

- 3.1 In Bradford West activities in primary schools focused on pedestrian safety sessions and practical pedestrian training for Year 3. There was a strong take up of Theatre in Education performances for Year 7 which addressed pedestrian safety. These activities are set out in Appendix 4.
- 3.2 In 2015 2016 the team will continue to address key issues in Bradford West identified from the Annual Road Casualties Report, through the activities outlined in Appendix 3.
- **3.3** Given the relatively small data-set for user and demographic groups for individual constituencies, district-wide casualty data is more generally used to inform some intervention priorities.
- 3.4 The West Yorkshire Safer Roads Delivery Group, which comprises of Road Safety Officers from each district, the police and Fire and Rescue, delivers regional road safety campaigns which are data led. Analysis of casualties and causation factors highlighted the vulnerability of 9 -12 year old pedestrians with failure to look properly being a major contributory factor. This was addressed in the group's most recent campaign through Theatre in Education targeting year 7 students.
- **3.5** A Project Officer, jointly funded by the West Yorkshire Local Authorities, operates at West Yorkshire level to address cycling and motorcycling issues. The officer's activities are outlined in Appendix 3.

Bradford District Road Safety Plan 2015 - 2018

3.6 The Bradford District Road Safety Plan has been updated, replacing the previous plan which covered the period 2012 – 14. The updated version, which covers 2015 – 2018 (attached as Appendix 5), sets out Safer Roads initiatives aimed at reducing road casualties across the district. The plan reflects the closer links with PH emphasising the importance of health, well being and quality of life.

4. FINANCIAL & RESOURCE APPRAISAL

4.1 The Road Safety budget allocation for education, training and publicity resources for 2015/16 is £32,800. This also covers contributions to wider West Yorkshire and Yorkshire and Humber campaigns and initiatives that have an impact on the Bradford District.





5. RISK MANAGEMENT AND GOVERNANCE ISSUES

- 5.1 Budget spend on Road Safety is currently prioritised against overall district casualty reduction priorities which are based on analysis of statistical data relating to road casualties. This analysis, underpinned by the District Road Safety Plan priorities, is used to establish key themes of a district-based approach for the following 12 month period. It is anticipated that a failure to maintain this approach would have a detrimental effect on future casualty prevention/reduction.
- 5.2 Without continued strategic use of resources the ability of the Council to achieve value for money through procurement savings as well as participating in partnership working on West Yorkshire and Yorkshire and Humber campaigns, initiatives and events would be at risk.

6. LEGAL APPRAISAL

6.1 The ongoing activities of the Road Safety team contribute to the Council's duties under the Road Traffic Act 1988.

7. OTHER IMPLICATIONS

7.1 EQUALITY & DIVERSITY

The Road Safety Team provides a diverse range of road safety programmes and activities that engage with individuals from across the Bradford West area.

7.2 SUSTAINABILITY IMPLICATIONS

Improvements in road safety conditions encourage a shift to more sustainable transport modes.

7.3 GREENHOUSE GAS EMISSIONS IMPACTS

Any increases in walking, cycling or public transport use encouraged by road safety improvements would have a positive impact on reducing Greenhouse Gas emissions.

7.4 COMMUNITY SAFETY IMPLICATIONS

The work of the Road Safety team contributes towards improving community safety in the following areas:

- Drivers and passengers speed, seatbelt wearing
- Pedestrian safety
- Vulnerable road users: children, cyclists; and motorcyclists
- Safety around schools





7.5 HUMAN RIGHTS ACT

None

7.6 TRADE UNION

None

7.7 WARD IMPLICATIONS

The information in this report is relevant to all wards.

7.8 AREA COMMITTEE ACTION PLAN IMPLICATIONS

Road Safety Team activities contribute to the Safer Communities priorities within the Bradford West Area Committee Action Plan. Through education, training, publicity and partnership working with other agencies and local people, the Road Safety Team address parking and speeding issues particularly around schools.

8. NOT FOR PUBLICATION DOCUMENTS

8.1 None

OPTIONS

9.1 That the Bradford West Area Committee identifies additional priority areas that could be addressed by the Road Safety team as part of their annual programme.

10. RECOMMENDATIONS

- **10.1** That the Bradford West Area Committee notes the information in respect of casualty trends and Road Safety activities in Bradford West.
- **10.2** That the Bradford West Area Committee continues to support the evidence based approach to determine Road Safety priorities.
- **10.3** That the Bradford West Area Committee supports the Bradford Road Safety Plan 2015 2018 attached as Appendix 5.

11. APPENDICES

- 11.1 Appendix 1 Road Casualties Bradford District 2009 to 2014
- 11.2 Appendix 2 Road Casualties Area Committee: Bradford West 2009 to 2014
- 11.3 Appendix 3 Road Safety Education Training and Publicity Programmes
- 11.4 Appendix 4 Work in Bradford West August 2014 July 2015
- 11.5 Appendix 5 Bradford District Road Safety Plan 2015 2018





12. BACKGROUND DOCUMENTS

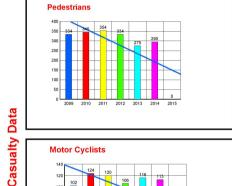
12.1 Devolution Report

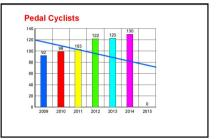





Bradford District. RTC between 2009 and 2014 run on 24.14.2015













Acc	2009	2010	2011	2012	2013	2014	2015	Total
Fatal Serious Slight Damage Total	20 180 1367 0 1567	10 177 1252 0 1439	12 197 1099 0 1308	13 193 1101 0 1307	10 168 981 0 1159	13 174 1059 0 1246	0 0 0 0	78 1089 6859 0 8026
Cas	2009	2010	2011	2012	2013	2014	2015	Total
Fatal Serious Slight Total	21 190 2131 2342	10 198 1881 2089	12 204 1664 1880	15 206 1745 1966	13 177 1482 1672	14 190 1548 1752	0 0 0	85 1165 10451 11701

Yearly Trend Report 24-April-2015 1






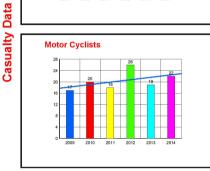
Bradford West RTC between 2009 and 2014 run on 24.14.2015













Acc	2009	2010	2011	2012	2013	2014	Total
Fatal	4	3	2	2	4	3	18
Serious	48	45	56	46	43	33	271
Slight	432	362	315	344	316	329	2098
Damage	0	0	0	0	0	0	0
Total	484	410	373	392	363	365	2387
Cas	2009	2010	2011	2012	2013	2014	Total
Fatal	4	3	2	2	6	4	21
Serious	52	53	56	49	45	35	290
Slight	688	564	500	553	497	492	3294
Total	744	620	558	604	548	531	3605

Yearly Trend Report 24-April-2015 1





ROAD SAFETY EDUCATION TRAINING AND PUBLICITY PROGRAMMES

Early Years and Primary School

- Nursery/Reception Teddy Takes a Tumble and Role Play
- Year 1 and 2 Role Play
- Year 3 Pedestrian Training Practical on road skills
- Year 3 and 4 Role Play 'It's Your Choice (pedestrian based) and In Car Safety
- Year 5 and 6 Charlie's Accident
- Cycling Training
- Parent/Carer Sessions
- Car Seat Checks and information sessions

Secondary School

- 1. Year 7 Ghost Street (pedestrian, cyclists and passengers)
- 2. Year 10 Too Young To Die (pedestrian, passengers)
- 3. Year 12/13 Drive For Life (pre driver)
- 4. Year 7 Theatre In Education, Pedestrian Distraction (TIE The Decision)

Resources

- Starting School and Transition
- · School Gate Parking information, banners and boards
- Be Bright Be Seen (Early years centres, schools, Mosques and Madrassas)
- Teddy Takes a Tumble Packs Annual
- To Mum and Dad Packs Annual circulation through Health Visitors
- Information for Mosques and Madrassas

National and Local Partnership Events and Initiatives

- Child Safety Week
- Brake Road Safety Week
- Stay Safe
- Positive Lifestyle
- Summer Holiday Programmes
- Area Coordinator Team Initiatives
- Multi Agency Events and Health Fairs
- Drivers Awareness Courses
- NHS Wheelchair Tests
- Adoption and Fostering Car Seat Training Sessions





Publicity

Drivers, passengers, adult cyclists, motorcyclists and pedestrians are targeted through publicity activities. Press releases, advertising on buses, radio, JC Decaux boards, and leaflets are used to put out key messages related to seat belt wearing, speed, the use of mobile phones, drink driving, distractions and awareness of other road users.

The team work with the other West Yorkshire and Yorkshire and Humber authorities on publicity campaigns and support the Governments 'Think' campaigns.

'Failure to Look' - targets all road users and is the latest campaign from the West Yorkshire Safer Roads Delivery Group encouraging all road users to share the roads safely and to look out for each other.

West Yorkshire Project Officer

- Tour de France/Yorkshire As part of the legacy a smartphone app has been produced providing tips and techniques for those attempting the 'Tour routes' or similar rural routes to stay safe.
- **Exchanging Places -** These events aim to give vulnerable road users an insight into the visibility issues drivers of large vehicles experience.
- **Be Bright, Be Seen Campaign -** This campaign was delivered in October 2014 and targeted cyclists on key arterial routes. The aim of the campaign was to tackle the increasing numbers of cyclists injured during the winter months.
- Considerate Cycling Campaign The campaign which asked cyclists to be considerate of other road users ran from March-May 2015. It utilised adverts created by Made in Leeds TV and saddle covers which displayed key messages.
- **DfT** The DfT working with the project officer ran a cycle awareness campaign Bradford in March 2015. Simple diagrams were used aimed at explaining to other road users why cyclists do what they do.





APPENDIX 4 Work in Bradford West August 2014 – July 2015

Key

Early Years and Primary School

- Nursery/Reception Teddy Takes a Tumble and Role Play
- Year 1 and 2 Role Play
- Year 3 Pedestrian Training Practical on road skills
- Year 3 and 4 Role Play 'It's Your Choice (pedestrian based) and In Car Safety
- Year 5 and 6 Charlie's Accident
- Cycling Training
- Parent/Carer Sessions
- Car Seat Checks and information sessions

Secondary School

- 1. Year 7 Ghost Street (pedestrian, cyclists and passengers)
- 2. Year 10 Too Young To Die (pedestrian, passengers)
- 3. Year 12/13 Drive For Life (pre driver)
- 4. Year 7 Theatre In Education, Pedestrian Distraction (TIE The Decision)

Bradford West August 2014 – July 2015												
School	N – RP/TTAT	R RP/TTAT	1 RP	2 RP	3 IYC/ICS	4 IYC/ICS	5 Charlie's Accident	6 Charlie's Accident	Cycling Yrs 4/5/6	PT Yr 3	Parent	
Thornton & Allerton												
Allerton	√RP	√RP	√RP	√RP	√IYC	√IYC						
Keelham												
Ley Top												
Sandy Lane												
St James' Church												
St												
Matthew's												
Catholic												
Thornton												
Thornton Grammar												
Heaton												
Frizinghall	√TTAT	√RP	√RP	√RP	√IYC	√IYC		V				
Heaton												
Heaton St Barnabas	√RP	√RP	√RP	√RP	√IYC	√IYC	√	V				
CE Lody David			-1									
Lady Royd Prep School	√	1	٧	,		,						
Bradford	√RP	√RP	√RP	√RP	√IYC	√IYC		√				





	Bradford West August 2014 July 2015											
Bradford West August 2014 – July 2015 School N – R 1 2 3 4 5 6 Cycling PT Parent												
School	N – RP/TTAT	R RP/TTAT	1 RP	2 RP	3 IYC/ICS	4 IYC/ICS	5 Charlie's Accident	6 Charlie's Accident	Cycling Yrs 4/5/6	PT Yr 3	Parent	
Girls												
Grammar												
(KS1&2)												
Bradford	• TII	E										
Girls												
Grammar												
(KS3&4)												
Belle Vue	• TII	E										
Boys												
Belle Vue												
Girls												
St Bede's	• TI	E (St Jose	eph's s	ite)								
Catholic												
Grammar			1	,					1	,		
Chellow												
Heights												
Special												
The	√											
Children's												
Place Day												
Nursery												
Heaton												
Manningham)			ı			T	T	A 1 / A	.		
Abbey									N/A	N/A		
Green												
Nursery &												
Children's												
Centre	4/DD								NI/A	NI/A	√	
Midland	√RP								N/A	N/A	V	
Road												
Nursery & Children's												
Centre												
Atlas	√RP	√RP	√RP	√RP	√IYC	√IYC	1	√		V		
Green Lane	VI (I	VI (I	VI II	VI II	VII O	VI I O	v	V		1		
Igra										*		
Miriam Lord	√	V	1	√	V		1	1 √		V		
Springwood	V	Y	Y	V	V	٧	V	Y		1		
Westbourne	√RP &	√RP								٧	√	
VVESIDUUITIE	TTAT	TTAT									٧	
Rainbow	11/1	11/1										
Primary												
Challenge		<u> </u>		<u> </u>	<u> </u>	<u> </u>	<u> </u>	<u> </u>	<u> </u>	<u> </u>		
College												
Juliege												





	Bradford West August 2014 – July 2015										<u> </u>
School	N –	R	1	2	3	4	5	6	Cycling	PT	Parent
Conoor	RP/TTAT	RP/TTAT	RP	RP	IYC/ICS	IYC/ICS	Charlie's Accident	Charlie's Accident	Yrs 4/5/6	Yr 3	raiciii
St Joseph's	• TI	E									
Catholic											
College											
Oasis	• TI	E									
Academy											
Lister Park											
Bradford											
Grammar											
Toller											
Lilycroft	√RP &	√RP									
Nursery	TTAT	TTAT									
Girlington										$\sqrt{}$	
Lilycroft											
Primary											
Lister	√RP	√RP	√RP	√RP	√IYC	√IYC					
Margaret											
McMillan											
St Cuthbert											
& The First											
Martyr's											
Catholic											
St Philip's CE		√	√	$\sqrt{}$	$\sqrt{}$	1	\ \ \	V		√	
Whetley	√RP	√RP	√RP	√RP	√IYC	√IYC	V	$\sqrt{}$			
St Edmunds	√RP &										
Nursery &	TTAT										
Children's											
Centre											
Farcliffe &											
Lilycroft											
Children &											
Family											
Centre											
Clayton & Fa	irweathe	r Green									
Clayton CE			√RP								
Clayton Village	√RP	√RP	√RP	√RP	√IYC	√IYC	√Cycle Safe	√Cycle Safe	√		
Crossley Hall											
St											
Anthony's											
Catholic											
Dixons	• TI	E				•	•		•		•
Allerton											
Academy											
	_										_



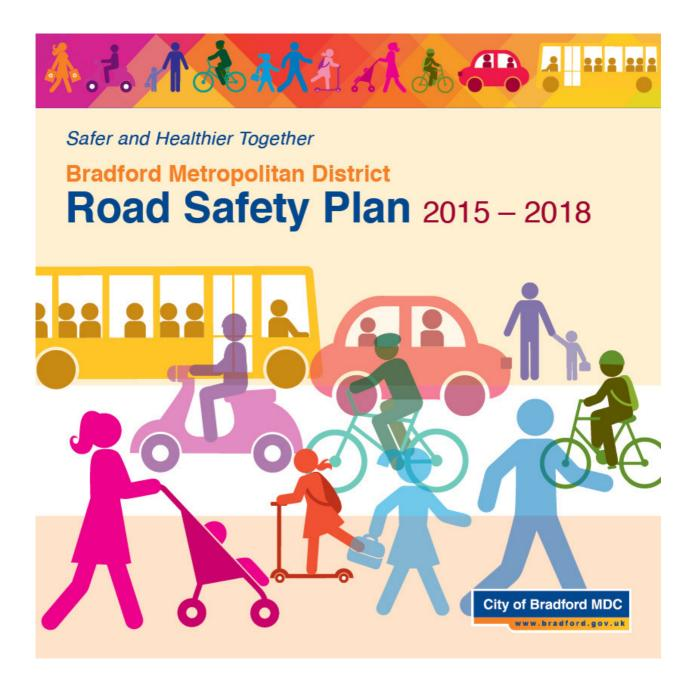


Bradford West August 2014 – July 2015											
School	N –	R	1			<u> </u>	5	6	Cycling	PT	Parent
	RP/TTAT	RP/TTAT	RP	2 RP	3 IYC/ICS	IYC/ICS	Charlie's Accident	Charlie's Accident	Yrs 4/5/6	Yr 3	raieiii
Bradford Central PRU											
City											
All Saints CE	√RP	√RP	√RP	√RP						√	
Copthorne											
Farnham										V	
Horton Grange	V	V	V	1	V	V	V	V		V	
Princeville										V	
St William's Catholic			1	1							
St Joseph's											
Princeville Children's Centre											
Dixons Music Primary		√RP	√RP	√RP							
International Food &											
Travel Studio School											
Dixons Trinity Academy	• TI	E	l	l						L	





Bradford District Road Safety Plan 2015 – 2018









Welcome

Foreword by Council Leader Councillor Dave Green

Welcome to the 2015 – 2018 Road Safety Plan which sets out the aims of the Council and its partners for improving Road Safety across the Bradford District.

The plan sets out how we, with our partners, will continue to work together with the involvement of local communities to make Bradford a safer place to live, work and travel. By making our roads safer we will also improve health, well being and quality of life.

Dave Green

Leader, City of Bradford Metropolitan District Council















Safer and Healthier Together

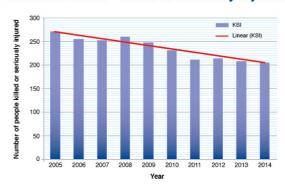
Where are we now?

The work we have done together with our partner agencies and with local people has made the roads of the Bradford District safer. We need to respond to the different characteristics within each of our communities to be able to sustain, and continue making, the improvements we have seen.

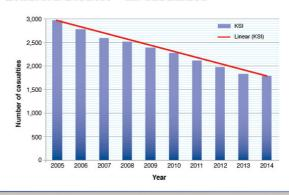
The Council has an overall responsibility to reduce road crashes and injury, and to work to regenerate local communities, to protect them from the harmful effects of road traffic including risk of road injury. Many traffic and safer roads matters, including road safety and reducing road casualties, are delegated to the constituency Area Committees for evidence-based prioritisation and local involvement and determination.

A significant proportion of funding for Safer Roads measures in Bradford is provided through the West Yorkshire Local Transport Plan.

Bradford District - killed or seriously injured



Bradford District - all casualties









Safer and Healthier Together



The West Yorkshire Local Transport Plan has set a target to reduce the number of fatal or serious road casualties in West Yorkshire by 50% by 2026.

This reduction target uses the 2005-2009 average figure as a baseline.

For the Bradford district this equates to a reduction from 248 to 124 casualties.

There are also Public Health aims to reduce :-

- Killed and Seriously Injured casualties on England's Roads.
- Hospital Admissions caused by unintentional injury.
- Infant Mortality
- Mortality rate from causes considered preventable













Road Safety Plan 2015 - 2018

Initiatives

- 1. Strengthening the links between the Constituency Area Committees and local communities
- The 5 Constituency Area Committees will deliver Safer Roads schemes and activities at a local level to tackle issues prioritised to address those sites with the worst casualty rates
- We will also work with local communities through Neighbourhood Forums, community groups and day-to-day contact with local residents to assist the Area Committees in determining where the problems are and what the community priorities are.
- Comprehensive local consultation exercises will take place to ensure that schemes are developed to best address safety issues and the needs of the community.









Initiatives

2. Providing and maintaining safer roads

- Highways improvement schemes will contribute to the reduction of road traffic collisions and associated casualties. Schemes will also seek to: -
 - Reduce vehicle speeds
 - Provide for safe pedestrian, cycle and horse rider movements
 - Encourage increased walking, cycling and public transport use
- We will undertake a comprehensive highway inspection and repair regime to ensure that roads and paths are maintained in a safe condition.









Initiatives

3. Promoting safer road use and influencing driver and rider behaviour

Raising road safety awareness and encouraging behavioural and attitude change through:

- The provision and advice of information to all categories of road users
- Participation in local and regional campaigns on speed, seatbelt use, mobile phones and drink/ drug driving and other inappropriate driving behaviours
- Support for the Governments 'Think' Road Safety Campaigns, linking them to local and regional promotions
- The distribution of resources and information to schools, children's centres, libraries, health, medical and community centres
- The provision of pre-driver education for secondary schools and other establishments
- Partnership work to deliver multi agency programmes.







Parking on zig-zags is and DANGE



Initiatives

4. Road Safety education and training

- We will provide education and training for pre-school, primary and secondary age groups with age appropriate messages covering: -
 - Pedestrian safety
 - Cycling safety
 - Car passenger safety
 - Driver safety









Initiatives

5. Reducing road speeds

- Continuing use of static and mobile safety camera sites including the ongoing monitoring of their effectiveness.
- Provide driver awareness courses for motorists marginally exceeding the speed limit.
- Enforcement of speed limits on local roads in response to the concerns of local residents.
- Introduction of 20mph zones/speed limits on residential roads as prioritised by the Area Committees.
- Provision of traffic management measures to address local safety concerns.









Key partners

Who is supporting the plan?



Councillor Val Slater Executive Member responsible for transportation and highways.

City of Bradford MDC



Martin Speed District Commander Bradford Distict





Derek Hughes Chief Inspector Roads Policing Operational Support Services, West Yorkshire Police.





Anita Parkin Director of Public Health.





Jane Held Independent Chair of Bradford Safeguarding Children Board



West Yorkshire Police Bradford Safeguarding Children Board

West Yorkshire Casualty Reduction Partnership NHS

West Yorkshire Fire & Rescue















We are all responsible for road safety











Contacts

Engineering Measures/Bradford Safer Roads Partnership

- Simon D'Vali Principal Traffic & Highways Engineer simon.dvali@bradford.gov.uk
 Tel: 01535 618375
- Andrew Smith Principal Traffic & Highways Engineer andrew.smith@bradford.gov.uk
 Tel: 01274 434674

Road safety - Education, Training and Publicity

 Sue Snoddy – Casualty Reduction and Road Safety Manager sue.snoddy@bradford.gov.uk
 Tel: 01274 437409

School Crossing Patrol contact details

 Sue Heaton – School Crossing Patrol Co-ordinator sue.heaton@bradford.gov.uk
 Tel: 01274 385636



The wording in this publication can be made available in other formats such as large print and Braille. Please call 01274 434642.





